# **Barwonside**



240 Gully Road, Ceres



240 Gully Road, Ceres



Source of image: City of Greater Geelong 2016.



Figure 4: J.T. Collins, 'Barwonside', front view, c.1980-85. Source: La Trobe Picture collection, State Library of Victoria, accession H94.200/649.



Figure 5: J.T. Collins, 'Barwonside', front and south elevations, c.1980-85. Source: La Trobe Picture collection, State Library of Victoria, accession H94.200/650.



Figure 6: J.T. Collins, 'Barwonside', rear and north elevations, c.1980-85. Source: La Trobe Picture collection, State Library of Victoria, accession H94.200/653.



Figure 7: J.T. Collins, 'Barwonside', front and south elevations, 1993. Source: G. Dekker, A. Greenwood & E. Taylor, 'Perspectives on Ceres', architectural conservation report, School of Architecture, Deakin University, 1993, p.45.

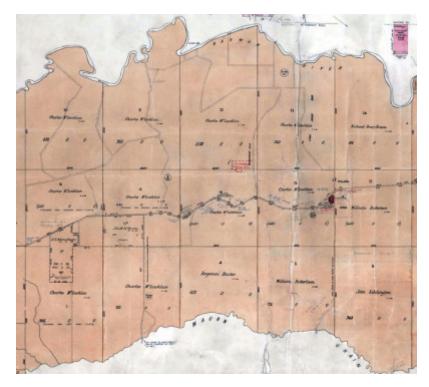


Figure 1: Part Barrabool Parish Plan, Dept of Lands & Dept of

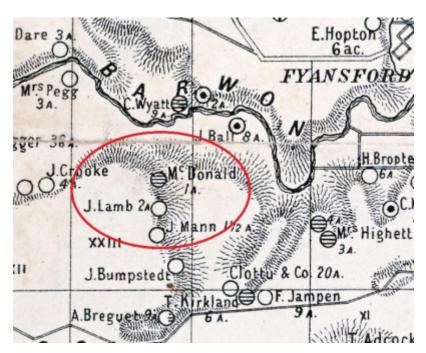


Figure 2: A. McWilliams, Plan of the Barrabool Parish, 1861, showing Robert McDonald's 'Barwonside' (circled). The small red squares represent the buildings on the property. Source: Jennifer Bantow, National Trust of Australia (Victoria) Geelong & Elong & Elong

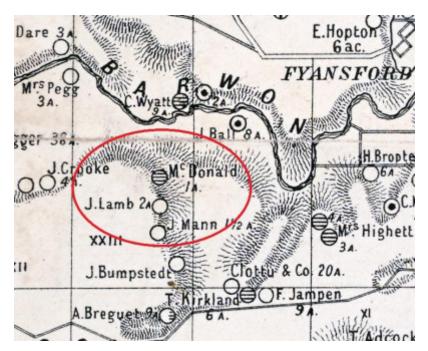


Figure 3: S.B. Bonney, Plan showing the Vineyards of the Geelong District, 22 September 1879. The blank circles represented healthy vineyards, the circles with horizontal lines represented vineyards that were not diseased but neglected, the circles with b

### Location

240 Gully Road CERES, GREATER GEELONG CITY

# Municipality

**GREATER GEELONG CITY** 

## Level of significance

Included in Heritage Overlay

## **Heritage Overlay Numbers**

HO2010

## **Heritage Listing**

Greater Geelong City

# **Statement of Significance**

Last updated on -

### What is Significant?

'Barwonside',240 Gully Road, has significance as physical legacy of the original development of the Barrabool

Hills for farming, agriculture and viticulture by Europeans from the mid 19th century. It is one of a distinctive number of similarly constructed dwellings that are peculiar to the area for their vernacular designs and siting within the Barrabool Hills landscape. Built in 1850-53 for Robert McDonald, a farmer from Northern Ireland, it was the location of his successful crop farm and one acre vineyard until his sold it to David Lamb in 1876. Members of the Lamb family farmed 'Barwonside' for over 100 years until 1978. While substantially deteriorated, the surviving significant Victorian vernacular fabric includes: symmetrical composition, single storey height, parapeted gable roof form (clad in slate), rear skillion wing (partially clad in galvanised sheet metal), front verandah, Barrabool stone wall construction, stone chimneys, centrally-located four panelled timber door, and the timber framed 12 paned double hung windows.

#### How is it significant?

'Barwonside', 240 Gully Road, Ceres, is historically and scientifically significant at a LOCAL level.

## Why is it significant?

'Barwonside' at 240 Gully Road has historical significance for its associations with the pioneering farming, agricultural and viticultural transformation of the Barrabool Hills by Europeans from the mid 19th century (Criterion A). Collectively, with other dwellings in the area of the period, it is a rare and endangered aspect of Victoria's pioneering history (Cirterion B). 'Barwonside' especially has associations with the Robert McDonald, Northern Irish farmer, and wife Margaret, and family, who built the dwelling between 1850-53 and established a successful crop farm and vineyard. McDonald contributed to the rural life of the Barrabool Hills during his tenure of the property, including his membership with the Barrabool Farmers' Society and as Secretary of the Moorabool Ploughing Match Committee. 'Barwonside' has a more enduring association with the Lamb family from 1876 until 1978. Successive generations of this family lived at and farmed the property throughout this period, beginning with David Lamb (between 1876 and 1883), John James Lamb (1883-1927) and Baden Lamb (1927-1978). The historical significance of 'Barwonside' is embodied in the surviving original fabric.

'Barwonside' at 240 Gully Road, Ceres, has scientific significance as a representative example of Barrabool stone construction for a rural dwelling built in the 1850s in the Barrabool Hills, reflecting a common and distinctive building material for the period that is now rare (Criterion F).

#### Theme

4. Transforming and managing the land

Heritage Study/Consultant City of Greater Geelong - Ceres Heritage Citations Project, Dr David Rowe, 2018;

Hermes Number 200346

**Property Number** 

## **Physical Conditions**

The stone dwelling, 'Barwonside', 240 Gully Road, Ceres, is situated on sloping rural land with a shallow setback from the Gully Road frontage. There is a gravelled driveway to the south of the dwelling which leads to a second dwelling first built in the early 1980s.1 The front boundary has an introduced timber post and wire fence with a row of senescent cypresses which appear to have once formed a hedge.

The symmetrical, single storey, Barrabool stone, Victorian vernacular styled dwelling has a parapeted gable roof form (clad in slate) and long skillion at the rear (clad in galvanised sheet metal). The main gabled roof extends at the front to form a verandah that is supported by temporary, paired slender timber posts. Early features of the design include the stone chimneys that project above the gable ends, centrally-located four panelled timber door, and the timber framed 12 paned double hung windows.

#### Condition

'Barwonside' is in very poor condition and is in disrepair. The roof has substantially deteriorated with slipped and broken slates. The render on the south wall has spalled and the mortar in the verandah stone wall base as disintegrated, possibly due to rising damp. In addition, the stonework and mortar in the chimneys has spalled, there are numerous cracks in the stone walls and there is damage to the front windows.

## Integrity

While the original Victorian vernacular design and construction of the dwelling is clearly discernible, the very poor condition has undermined its integrity to a notable degree. While much original fabric survives (apart from the original verandah posts that have been replaced with temporary posts to support the verandah) 'Barwonside' has low-moderate integrity.

This place/object may be included in the Victorian Heritage Register pursuant to the Heritage Act 2017. Check the Victorian Heritage Database, selecting 'Heritage Victoria' as the place source.

For further details about Heritage Overlay places, contact the relevant local council or go to Planning Schemes Online http://planningschemes.dpcd.vic.gov.au/