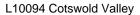
Cotswold Valley







L10094 Cotswold Valley

Location

SHERBROOKE VIC 3789 - Property No L10094

Municipality

YARRA RANGES SHIRE

Level of significance

Regional

Heritage Listing

National Trust

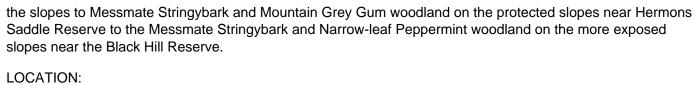
Statement of Significance

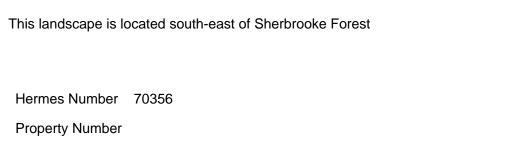
Last updated on - August 13, 2007

The Cotswold Valley landscape is of high regional significance within the Dandenong Ranges due to its outstanding visual qualities and proximity to Sherbrooke Forest.

This delightful valley provides a remarkable visual diversity within a very small-scale landscape. The strong contrast of open pasture and the warm red-brown of ploughed fields against the deep rich green of Sherbrooke Forest is heightened by the sense of enclosure provided by the surrounding ridge lines. From some of the higher points along Grantulla and Jacksons Hill Roads magnificent views of metropolitan Melbourne are partially framed by the tree covered valley of Sherbrooke Forest.

The remnants of forest vegetation, generally following the stream lines, add another feature to this landscape. The communities represented in these forest remnants are surprisingly diverse ranging from the fern gully community dominated by Mountain Ash in the north-west corner, to another distinct Mountain Ash association on





This place/object may be included in the Victorian Heritage Register pursuant to the Heritage Act 2017. Check the Victorian Heritage Database, selecting 'Heritage Victoria' as the place source.

For further details about Heritage Overlay places, contact the relevant local council or go to Planning Schemes Online http://planningschemes.dpcd.vic.gov.au/